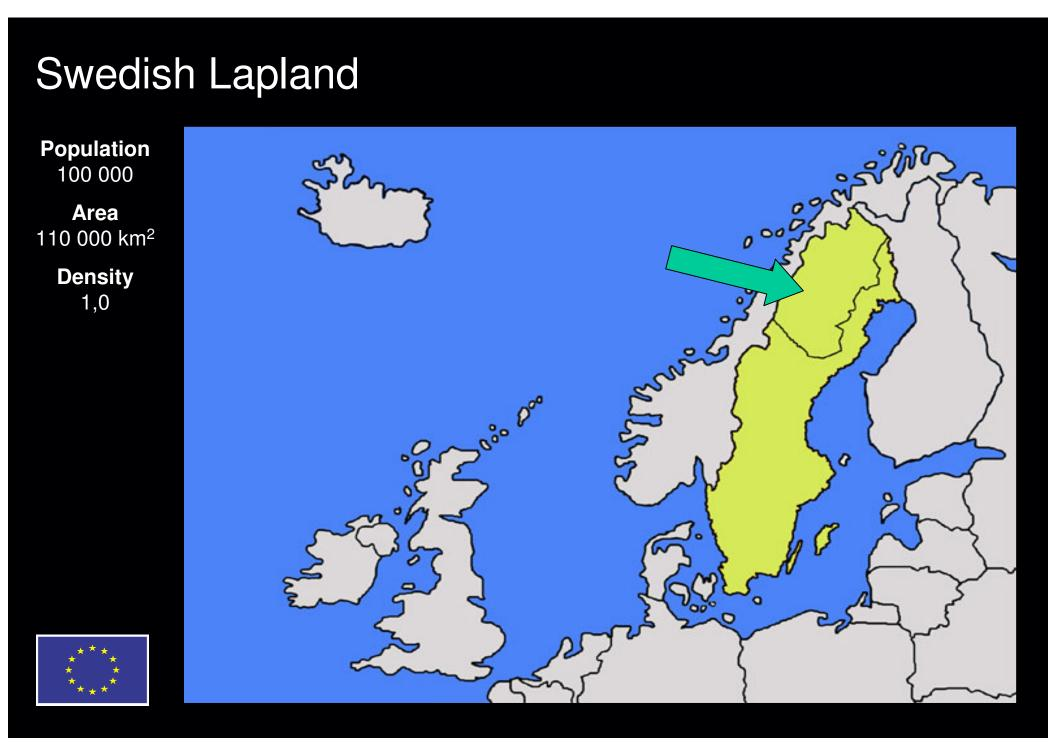
Vindel River and Sorsele Swedish Lapland









VINDEL RIVER, Swedish Lapland

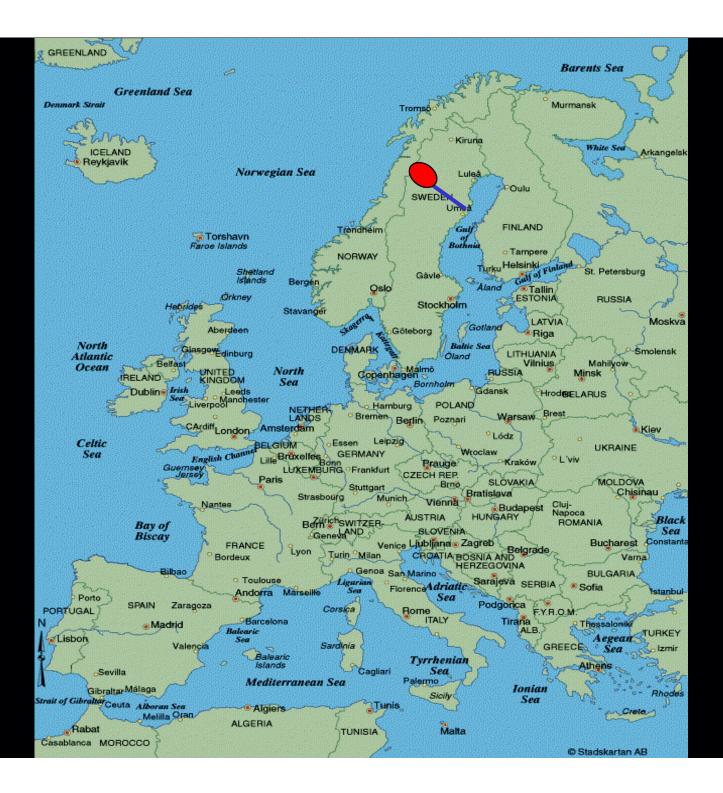
The VINDEL RIVER VALLEY hosts the Vindel River (Vindelälven) 450 km long and a Nature 2000 area. The river is protected from any hydroelectric exploitation and classified

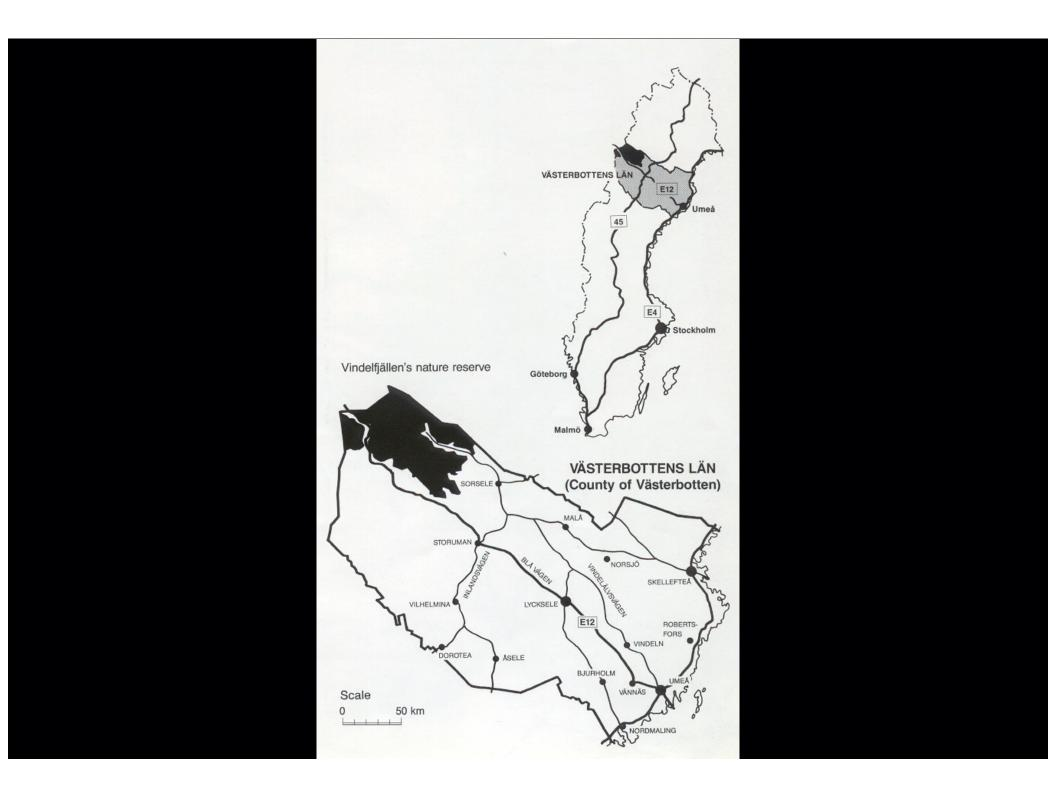
as a river of national importance



VINDEL RIVER, Swedish Lapland

The VINDEL RIVER VALLEY also hosts the Vindel Mountain Nature Reserve (Vindelfjällen), a Nature 2000 area and one of the largest protected areas in Europe (5 500 square kilometres)



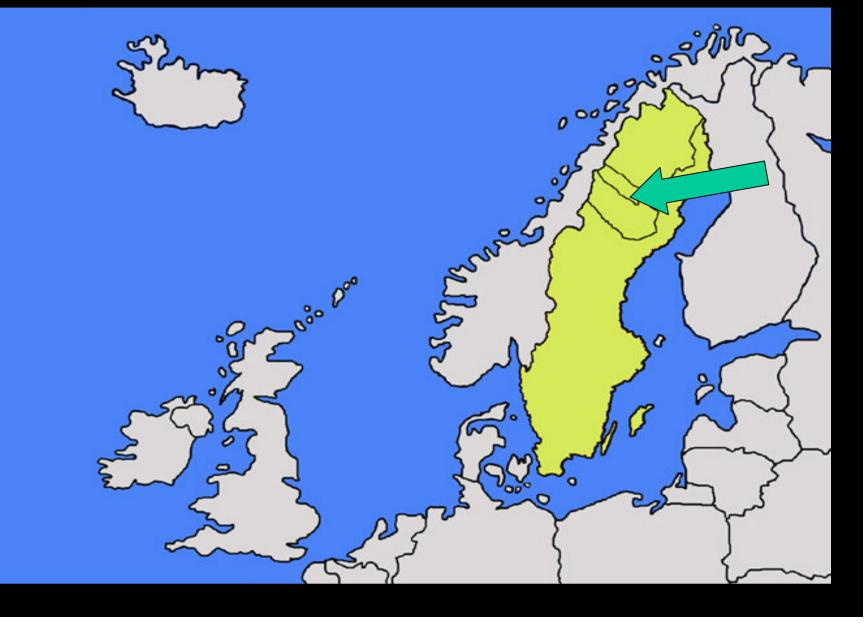


Sorsele Municipality

Population 2 800

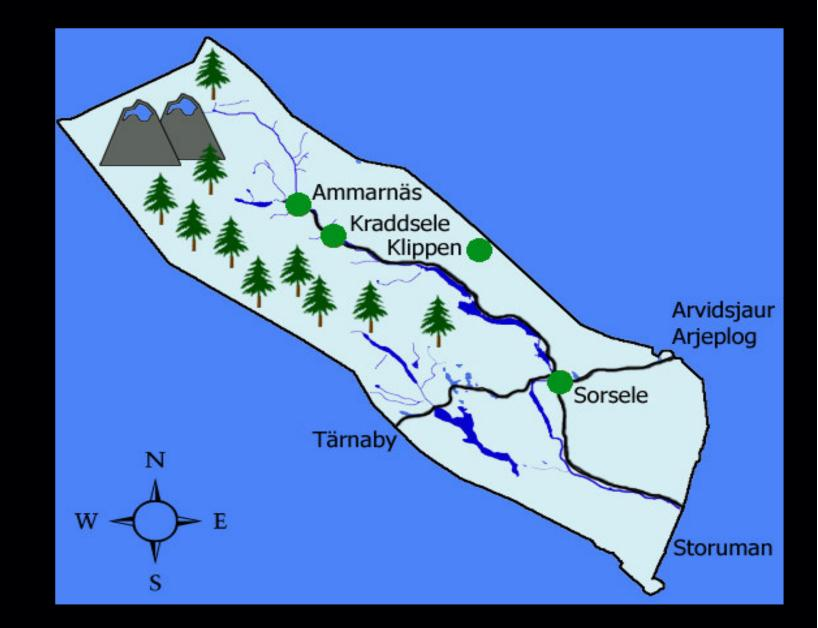
Area 7 500 km²

> Density 0,4





Sorsele















Infrastructure in roads, railways, airfields and tele communication is satisfactory

The Inland Road (E 45) The Inland Railway Arvidsjaur and Storuman airports GSM and Broadband

Forestry and agriculture is declining. There are only four milk producers in the municipality. Car testing winter season is growing and gold mining is turning into a new "Klondyke" era

Businesses are expanding in tourism and small scale food refining



Nature Based Tourism NBT

Vindel River Businesses









Ammarnäs Fishing Centre

Ammarnäs Fiskecentrum och Wärdshus Ammarnäs

Bodil and Ulf Johansson





Giertsbäcksdalens Wilderness Centre

Giertsbäcksdalens Vildmarkscenter Klippen

Marie and Martin Långberg

Sami Culture in the Vindel Mountain

RenSame i Vindelfjällen Kraddsele

Inger Hellman and Lars-Anders Jonsson











Holmen Holiday Inn

Pensionat Holmen Sorsele

Ragnvi and Jan-Erik Sorsén



In January 1999...

Dagar vid älven Days by the River














Nalovardo Ice Climbing Wall





Vindel Fairy Vindelälvan









www.snowmagic.eu











RTN SWEDISH LAPLAND



www.rtnsweden.se



www.destinationlappland.com



DESTINATION LAPPLAND AB Market and Sales Office Stockholm



